

# **NOTICE TO MARINERS**

# DUDGEON OFFSHORE WIND FARM CONSTRUCTION WORKS

NOTICE IS HEREBY GIVEN that construction activities are in progress at the Dudgeon Offshore Wind Farm and Export Cable Corridor.

Foundation installation is completed and the Offshore Substation (OSS) has been installed. The vessel SEA Challenger will be working at the OSS location for topside work and will later perform the wind turbine generator installation onto the Wind turbine foundations (TP and MP). Work is planned to start end of August /early September, 2016 and be completed in Q3, 2017

#### **Cable Installation**

The NDEAVOR cable laying vessel, operated by VBMS, will install inter-array cables to connect wind turbines to the offshore substation. This operation is on-going and expected to be completed mid-September 2016.

The Grand Canyon will be performing burial of the Inter Array Cables and for the unprotected section of the export cable (ref. p6). This operation is expected to start late - August 2016 and be completed late November.

## **Guard vessel**

The Adventure will act as a guard vessel to safe guard the wind farm area. During port calls, Advance will be her back-up. Adventure will be on location from end April expected to be completed late October.

The Rachael S will act as guard vessel at the cable jointing location until splice is trenched and protected.

The vessel Vestland Cygnus will be used for personnel accommodation at the Dudgeon field area, and for transfer off personnel based on "walk to work" onto TP's and the OSS. Vestland Cygnus will be on location from early July until late 2016.

Ndeavour and Vestland Cygnus are supported by personnel transfer vessels



#### **Commissioning activities**

For the commissioning work there are several Crew transfers vessels that operate in the field on a daily basis. This activity is ongoing and will continue until commissioning is completed in 2017.

#### **GENERAL**

MARINERS ARE HEREBY INFORMED that a statutory construction Safety Zone (exclusion zone) is in place at the wind farm site. This safety zone is defined by:

A 500 metres radius around each wind turbine, offshore sub-station and their foundations whilst work is being performed as indicated by the presence of construction vessels; and

A 50 metres radius around each wind turbine, the offshore sub-station platform and associated foundation structures installed, complete or incomplete but waiting to be commissioned as part of the Dudgeon offshore wind farm where personnel are present on, or are being landed on or being taken from, the structures.

All vessels will exhibit appropriate lights and shapes prescribed by the International Regulations for Preventing Collisions at Sea.

ALL VESSELS ARE REQUESTED to give all construction and support vessels a wide berth.

MARINERS ARE ADVISED to navigate with caution and keep continued watch on VHF Ch. 16 when navigating the area.

A further notice to mariners will be issued when these works are completed, expected autumn 2016.

Please direct any enquiries regarding this notice to: Statoil Wind Control Centre - statoilwindcontrol@statoil.com

A copy of this notice can also be found at:

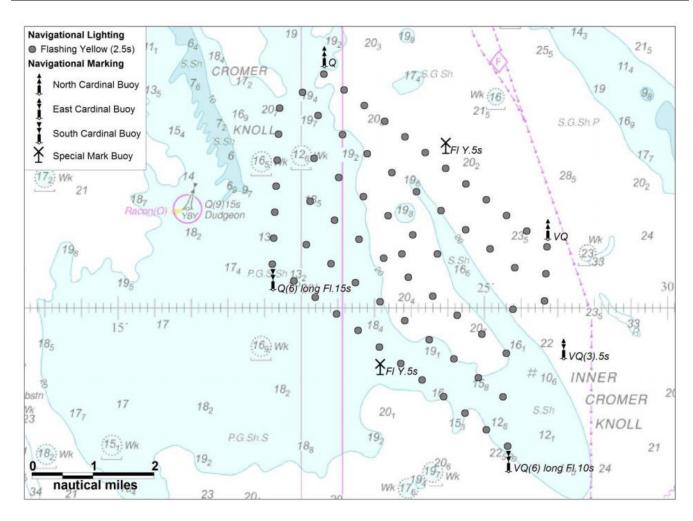
http://dudgeonoffshorewind.co.uk/news/notice-to-mariners



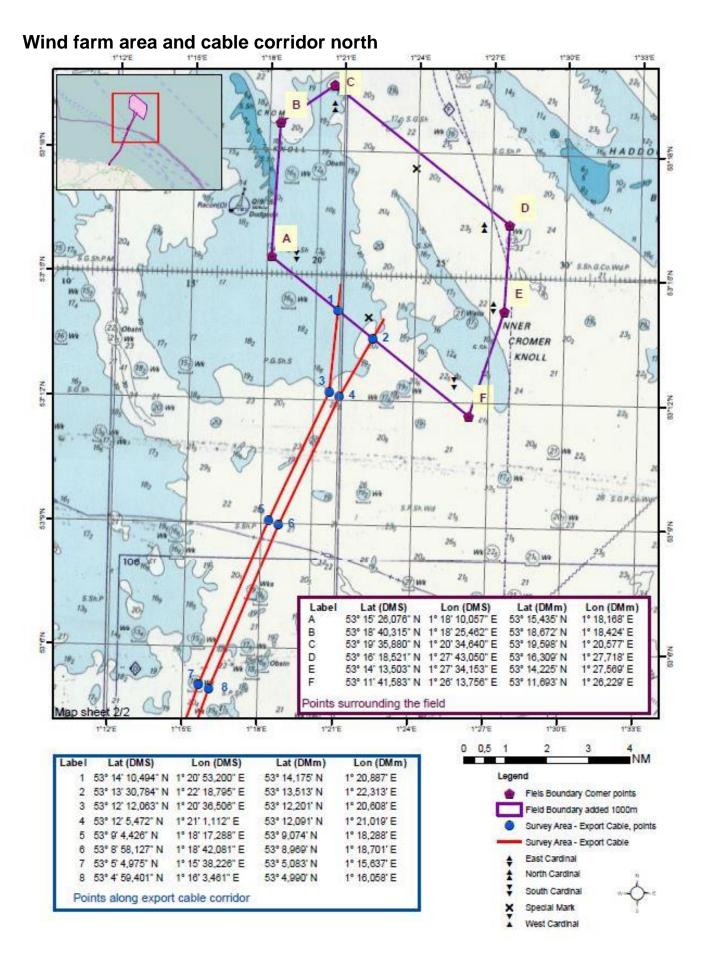
#### SITE DETAILS

## Position of Navigation Buoys demarcating the Dudgeon Offshore Wind Farm site

| Mark           | Location            | Name         | Latitude      | Longitude    | Status    | Flash Character   | Code | Range |
|----------------|---------------------|--------------|---------------|--------------|-----------|-------------------|------|-------|
| North Cardinal | NW Cardinal         | N-DOW        | 53° 19,102' N | 1° 20,592' E | Temporary | Q                 | 601  | 5nm   |
| Special Mark   | Special Mark North  | DOW - SM - N | 53° 17,631' N | 1° 23,919' E | Temporary | Fl.Y.5s           | 328  | 5nm   |
| North Cardinal | North East Cardinal | NE - DOW     | 53° 16,277' N | 1° 26,691' E | Temporary | VQ                | 501  | 5nm   |
| East Cardinal  | East Cardinal       | E- DOW       | 53° 14,320' N | 1° 27,123' E | Temporary | VQ(3).5s          | 508  | 5nm   |
| South Cardinal | SE Cardinal         | S - DUDGEON  | 53° 12,470' N | 1° 25,617' E | Permanent | VQ(6) long Fl.10s | 516  | 5nm   |
| Special Mark   | Special Mark South  | DOW - SM - S | 53° 14,012' N | 1° 22,132' E | Temporary | Fl.Y.5s           | 328  | 5nm   |
| South Cardinal | SW Cardinal         | SW - DOW     | 53° 15,451' N | 1° 19,188' E | Temporary | Q(6) long Fl.15s  | 631  | 5nm   |

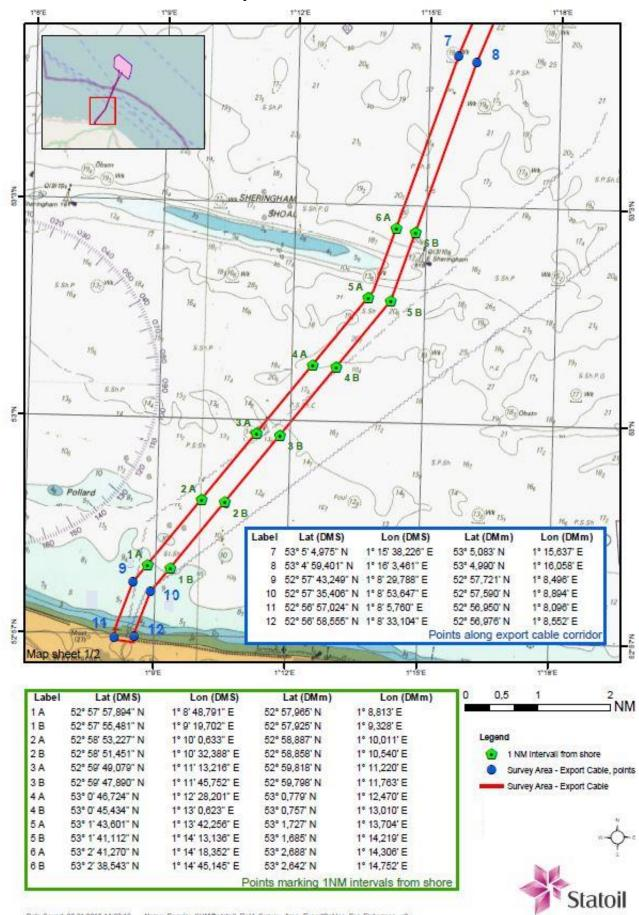








## Cable corridor south and export cable landfall





#### **GUARD VESSEL LOCATION**

#### **Unprotected section of the Export Cable.**

There is an unprotected section of the export cable on the seabed awaiting burial. This location is defined by the following area:

Cable End: 381789 E, 5877403 N / 53° 01.984' N, 001° 14.229' E Clump Weight: 381808 E, 5877449 N / 53° 02.009' N, 001° 14.244' E

Holdback anchor / Marker buoy for initiation clump weight Clump Weight: 381582 E, 5877163 N /  $53^\circ$  01.853' N, 001° 14.048' E Cable End: 381621 E, 5877206 N /  $53^\circ$  01.876' N, 001° 14.082' E



#### **KEY CONSTRUCTION VESSEL CONTACT DETAILS**

## **Ndeavour**



Callsign: 5BVG3

Bridge phone: +87 0773 187 969 / Vsat. +31 10 713 05 28

E-mail: NDEAVOR-captain@boskalis.com

## **Grand Canyon**



Callsign: 3EVR8

Bridge phone: V-sat: +47 22 03 44 99

Captain: V-sat +47 21 03 45 00 / Immarsat +870 773205466

E-mail: master@grand-canyon.no / Gc1bridgesupt@helixesg.com



### Adventure



Callsign: 2IFE4
Bridge Phone: TBA

E-mail: adventureGS@gmail.com

## Rachael S



Callsign: 2FSB

Bridge Phone: GSM, mob 07880581433, SAT.TEL: 0088 1622469422

E-mail: rachaelsgy305@e-catch.co.uk







Callsign: MZNA6

Bridge Phone: Sat. Phone: 00870773231090/01947 240024

E-mail: adventureGS@gmail.com

**SEA Challenger** 



Callsign: OWLQ2

Bridge Phone: E-mail:



## **Vestland Cygnus**



Callsign: C6BW7

Bridge Phone: VSAT.TEL: +4723677230; +4723677230 / GSM: +47 41 43 02 07

E-mail: <a href="mail:captain.cygnus@vestlandoffshore.no">captain.cygnus@vestlandoffshore.no</a>; <a href="mail:bridge.cygnus@vestlandoffshore.no">bridge.cygnus@vestlandoffshore.no</a>